


Profile of DARGAPUR UNION



Upazila: Ashasuni, District: Satkhira

December 2014

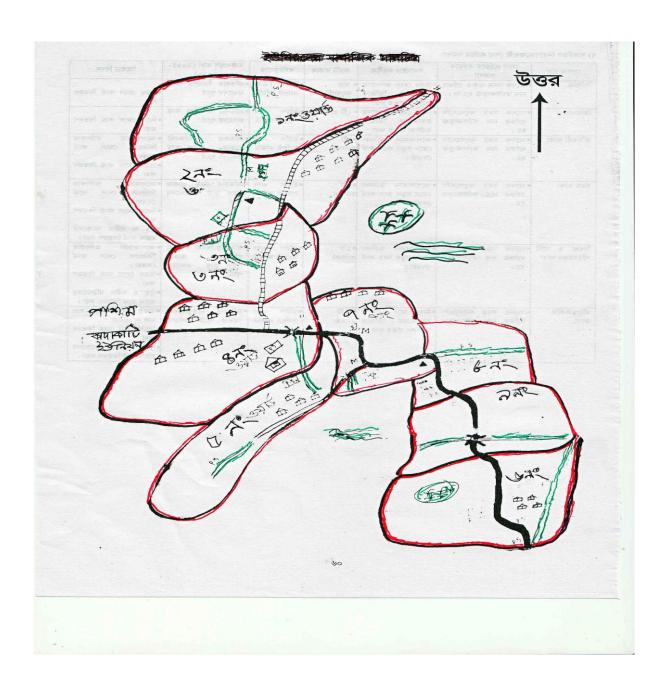
Local Capacity Building and Community Empowerment (LCBCE) Programme.

Supported by: Unicef

Table of Content

SI#	Content	Page
1.	Union Map	03
2.	Background, Socio-economic conditions , Disaster Vulnerabilities	04
3.	Socio-economic condition	04
4.	Geography	04
5.	Disaster/ Vulnérabilités	04
6.	Hard-to-Reach Areas.	05
7.	Population in general	05
8.	Child Population	05
9.	Snapshot of situation of children and women in the union	06
10.	Health and Nutrition	07
11.	Situation of Birth Registration, Disability and Child Marriage	80
12.	Child Labour	09
13.	Education: Pre Primary, Primary and Secondary level	09
14.	Water and Sanitation	10
15.	Service by NGOs	10
16.	Union Parishad Functional Status	10
17.	Table 1.1: Ward wise Sex disaggregated population data	12
18.	Table 1.2: Age specific child population	13
19.	Table 2.1: Ward wise number of Children fully immunized or left out	14
20.	Table 2.2: Ward wise number of pregnant women with status of IFA intake	15
21.	Table 2.3: Infrastructure and facilities/ Health & FP	16
22.	Table 2.4 and 2.5: HR status of Health and FP	16
23.	Table 3.1: Situation of birth registration child labour, disability	17
24.	Table 4.1: Pre-primary Education coverage	18
25.	Table 4.2: Primary Education coverage	19
26.	Table 4.3: Secondary education coverage	20
27.	Table 4.4: Infrastructure and facilities of Educational institution	20
28.	Table 4.5: HR status of Institution	20
29.	Table 5.1: Source of safe water and water Coverage	21
30.	Table 5.2: Sanitation Coverage	22
31.	Mapping of NGO Programmes	23
32.	Civil Society: List of Key Influential peoples and their contact no.	23
33.	Name and contact number of Chair persons of 5 key standing committees	24
34.	Important Mobile number of Union Parishad	24

Map of Dargapur Union



1. Background, Socio-economic conditions, Disaster Vulnerabilities

1.1 Background

Dargapur is a Union of Assasuni upazila of Satkhira district. It is 30 kilometres away from Ashasuni Upazila head quarter. The UP complex is located at Dargapur village. The UP has been established in 1960 by the Pakistan Government. The first Chairman of the union was Md. Nazrul Islam who was nominated by the elected ward members. The present UP chairman is Mr. Jamir Uddin. Total area of the union is 22.46 sq. km with 16,200 populations in 10 villages. Population density is 996 per Sq km (Census 2011). Union Parishad consist (9) nine ward members and (3) three women members who were elected by direct peoples vote and took charge in May 2011. Communication within the union is also good except few villages those are heard to reach. 78.69% people of the union are Muslim and rest 21.31% are from Hindu religion.

1.2 Socio-economic condition:

Like other rural areas of Satkhira district about 75% percent (approx.) people are living below poverty line. Main occupations of the population are agriculture, fishing, day labor, rickshaw/auto bike puller and small trades. The main agriculture crop is paddy. There are lots of forests cultivated by the government and private farmers. Fishing is considered as major livelihood, children are engaged in fishing boats resulted deprivation of their rights which is main concern of education. Total literacy rate in the union is 46.6%, of which male 52.5% and female 41.1% (Census 2011). There is no government and private Bank in this union but it has 2 medium size village markets. However, there are NGO,Najarin Mission ,SUS who are involved in micro–credit/financing programme. World Vision, Rupantor are works on good governance. Cow and buffalo milk is available.

1.3 Geography:

The union is surrounded by Paikgasa upazila of Khulna district in the east, Borodal union is south, Kulla and Budhata union in the west and Tala upazila in the north.

1.4 Disaster and Vulnerabilities:

The union is situated on the bank of Morischap River and embankment is not so good. Maximum area of the union is coastal belt so Cyclone, heavy rainfall, and tidal wave hits almost every year and affects the people, damages their houses and crops, increase their sufferings which make them poor/ultra-poor. Poverty is persistent due to natural disaster and low income growth in the union. In the rainy season paddy, vegetable and other crops usually suffered by water logging. Fish farmer's loss their fishes due to overflow of water. During last two devastating cyclone; SIDR and AILA the union has tremendously affected. Cyclone Preparedness Programme (CPP) is working at the union since AILA hits in 2009 on cyclone preparedness and early warning system. They have 9 units and 135 trained volunteers and among them 45 are female. There is 2 cyclone shelter at Khariati and Dargapur village which is 4 km away from UP office. The condition of the shelters are poor

and not child friendly. The UP Chairman is trying to manage fund from LGED for repairing the cyclone shelter.

The Union Disaster Management Committee (UDMC) has assessed the disaster vulnerabilities and developed disaster preparedness and response plan in the last year with the support of LCBCE - UNICEF.

1.5. Hard-to-Reach Areas:

There are very few hard to reach areas in this union as internal communication is improving. Motor cycle and Engine van are usually used within the union for communication. People do not face much difficulty to have access to social service facilities. Distance and communication mood are given below:

SI#	Name of Village	Distance from Union Parishad	Mood of Communication
1	Khariati	3.1 KM	Engine van, Motor Cycle
2	Sreedharpur	3.2 KM	Motor Cycle, Engine van
3	Khasbagan	2.5 KM	Engine van, Motor Cycle
4	Sonai	3. 5 KM	Engine van, Motor Cycle
5	Takipur	2.5 KM	Engine van, Motor Cycle
6	Jhaibunia	3.2 KM	Engine van, Motor Cycle

2. Population Profile:

2.1 Population in general

According to population Census 2011 The Union has a total population 16,200 in 4,021 house hold and population density is 996 per Sq Km. But there is a significant variation on the size of population of the Union as "the holding assessment 2013-2014" which was conducted by union parishad, itself, and enumerated the total population 21,857 and the number of households 5137. The Union Parishad claimed that the holding assessment is updated and correct. Around 78.69% population of this union are Muslim and 21.31% are came from Hindu religion.

The details are shown in the Table 1.1 in the Annex I.

2.2 Child Population:

According to the Census 2011, total child population in the union from 0 to 19 years are 6,489 which is 40.05% of total population (0-4 is 1369, 5-9 is 1912, 10-14 is 1863 and 15-19 is 1345). Community data provides more age specific information than census data and the total child population from 0 to 18 years are 8,825, 0-5 year is 2040, 5 to 6 years 797, 6 to 10 years 2049 and 10 to 18 years 3939. This gives an increased population number than Census as usual.

Table 1.2 shows the details.

Part B: Situation of Children and Women

The following chapters describe the sector wise facilities and situation of children and women in the Union. The following table gives a snapshot of the situation of children and women in the union:

Table 1: Snapshot of Situation of children and women in the union

Indicators	Total	Received	Not Received
Number of pregnant women who have received / not received IFA tablets	168*	148*	20*
No of pregnant mothers who have completed 4 ANC visits	168*	142*	26*
No of delivery take place in health centers (institutional delivery)			No data
No of 1 year old children having / not having birth certificates	721**	60**	661**
No of birth registration within 45 days of birth		32**	
No of 1 year old children who have completed all the vaccines and left out	624*	616*	08*
No. of children <5 with / without recommended weight and height			No data
No. of children in PPE/ out of PPE	352*	336*	16* But BRAC covered 197 child through 7 Centre
No. of children in / out of school (Primary)	1531*	1531*	But drop out child 98 covered by 7 ABL school run by JCF
No. of children in / out of school (Secondary)		1500*	258 are Madrasa student
No of children engaged in labor		183**	
Children with disabilities		58**	
No. of children not living with families			No data
No of children below 18 who are married			No data
No of households with / without access to safe water sources	5137**	4829**	308**
No of households with / without sanitary latrines	5137**	2154**	2983**
No of female headed households			No data

^{*}administrative data, **community data ***BRIS data as of January 2014

The union has 168 pregnant women as of November 2014 and out of them 148 have visited the health center for checkup and took the IFA tablet. However 142 Pregnant Women have completed 4 ANC visits and only 26 not receive the full package of service. None of the health centers in the union have any facility for deliver so no administrative data is available on this indicator. The table above shows that 616 under 2 years' age children received full coverage of vaccination out of 624. Community data also shows that 8 children not received full package of vaccine. Data are not available on nutritional status of children in any form. Community do not have much idea on this however, they identify healthy (fatty) and unhealthy (thin) children and think that most of the children are healthy. Health centers do not record the height or weight of the children. 60 children of 1 year have birth certificate out

of 721 (Community data). Birth registration within 45 days are only 32 but overall birth registration status of Dargapur union is good. As upazila primary education office there are 352 children and out of them 336 are enrolled in PPE at GPS. But National renowned NGO BRAC run 7 PPE Centre and covered 197 children in this union those are out of GoB report DPEO Survey also mentioned this union has primary aged children 1531 and all are enrolled in primary school. On the other hand NGO JCF run 7 ABL school and covered 98 primary level drop out children those also not included in GoB status. There are 1242 children enrolled in secondary level school and 258 enrolled in Madrasa but no data in GoB or community about drop out number from secondary level. As community assumption significant number of children are out of secondary education in the union. Child marriage is occurred but it is not recorded as the age is recorded above 18 years in the register during marriage.

3. Health and Nutrition:

3.1 Situation of Children and Women in the Union

According to the community 706 children have received full package of vaccines out of 721.

This figure varies with the data provided by health sector which is 624 and received full doze of vaccine are 616 that means only 08 are out of vaccine received. Community think that every child is vaccinated may not be full doze however, there might be a few left out children which are not counted or recorded.



Table 2.1 shows the Number of children fully immunized or left out in Annex II.

Community data says that the Union has 160 pregnant women as of October 2014 but only 73 have completed 4 ANC visits and 57 have consumed @ 100 IFA tablets during last six months (Source: WDC as of September 2014). This data varies with the administrative data i.e. Family Planning Office enlisted 168 pregnant women out of which 142 have completed 4 ANC visits and consumed @ 100 IFA as of November 2014.

Table 2.2 shows the Number of Pregnant women with status of IFA intake in Annex II.

Few institutional deliveries take place in the upazila level. Institutional delivery is very low and it is assumed by the community that 10 to 15 deliveries take place in upazila/ district health center. These deliveries mostly occur in case of complicacy or in the case of women from well off families or who are very aware.

3.2 Facilities and services available in the Union: The Union has a Family Welfare Center

(FWC), 3 functional Community Clinics (CC), 8 Satellite Clinics and 24 EPI sites. There are health services in the Union provided by NGOs which are mainly community awareness.

Table 3.3 in annex II shows the available facilities in the Union.



3.3 Status of Human Resource:

3.3.1 Department of Health: The Union is served by 1 SACMO, 1 Assistant Health Inspector (AHI), 3 CHCP and 3 HA. There are no vacant position but community people are not getting quality service due to less commitment of health staffs.

Table 2.4 in annex II shows the HR status of Health services in the Union.

3.3.2 Department of Family Planning: The Union is served by 1 SACMO, 1 Family Welfare Visitor (FWV), 1 Family Planning Inspector (FPI), 4 out of six Family Welfare Assistants (FWA) but there are vacant position 2 FWA .As community people information they are not getting satisfactory service from the Family planning department.

Table 2.5 in annex II shows the HR status of Family Welfare services in the Union.

4. Situation of Birth Registration, Disability, Child Marriage and Child Labour

- **4.1 Birth Registration:** A significant number of children of one year old do not have birth certificate even they are not registered in BRIS. Community data shows that only 60 children have birth certificates till December 2014, only 32 child births were registered within 45 days of birth (BRIS data). The Union Parishad is well equipped for providing services for ensuring birth registration of children. It is served by a Secretary, and two UISC Entrepreneurs. This progress happened with the support of the District, Upazila administration, UNICEF and NGOs joint efforts. The UP is providing free services to the children of below two years.
- **4.2 Children with Disability:** There are 58 children with disability in the union. Few of them are attending school and many of them do not have opportunity to attend school as the school does not have physical structure or friendly environment that encourages them to stay. Data are not available neither with the community or the government department on how many children are attending schools and how many do not attend.
- **4.3 Child Marriage**: Though child marriage occurs, no data available on child marriage.
- **4.4 Children detached from families:** Some children are detached from their family. However, the community do not have information on whether these children are all orphan or where they are engaged. The UP is trying to collect the real information and accordingly make a plan for their survival.
- **4.5 Status of HR:** The Union has <u>one Secretary</u> who is responsible for all the activities in the UP including birth registration. According to the UP Act 2009, the UP should have at least another staff who will look after the accounts and other administrative issues. However, the UISC Entrepreneurs are providing support in birth registration. The Union is also served by a government social worker.

4.6 Child Labour: According to the community the Union has 183 children who are engaged with informal labour force. Children are mainly engaged in brick field, fishing and non-formal sector like in the tea stall and small hotels and restaurants. And these children are out of schools. Though some of the children are getting conditional cash transfer from the government supported by UNICEF, it is not able to cover all of the children out of school.



5. Education: Pre Primary, Primary and Secondary Education

5.1 Coverage of Education: According the survey conducted by the DPE, the Union has a

total of 352 pre-school aged children and 336 are enrolled in pre-primary class run by government. National NGO BRAC run 7 PPE Centre in this union and covered 197 children those were out of GoB status (upazila primary education department survey). Actually they (DPE) shows total number of children those were enrolled in PPE class run by government schools. The total number of children of aged 5 to 6 differs with the data provided by



community which is 797. NGOs do not conduct any survey on how many eligible children are in the Union rather they use the departmental data and enrol children within the surrounding area of the school. According to the community people, there are many children who do not attend in pre-primary class because lack of knowledge on early learning age, shortage of centres or school within their reach (within a kilo meter) and for poor road communications.

At primary level there are 1531 children of 6-10 years old and all are enrolled in the primary schools run by Government that means 100% children are enrolled and there are no out of school children. But one NGO named JCF run 7 ABL school and covered 98 primary level drop out children those are not included in GoB status. According to community information till some children are not enrolled in the primary schools. Many children are attending Madrassa for their education both at primary and secondary level and data are not available. Community data of this age group differs with the administrative data.

At secondary level, there are 1242 children are enrolled in different schools (Girls: 582 & boys: 660) and 258 enrolled in secondary level Madrasa. Students are enrolled in four secondary level registered schools and 2 secondary level Madrasa within and adjacent to the union. According to the Table 4.3 there are no data for out of school children.

Table 4.1, 4.2, and 4.3: shows the data on Children enrolment in education in Annex IV.

5.2 Available Facilities: The Union has 8 Government Primary Schools (GPS), JCF run 7 ABL school & BRAC run 7 PPE canters to cover, primary education and drop out children. There are 2 secondary school and 2 secondary level madrasa to cover the secondary level education. All the villages of this union have at least one GPS/NGO school.

Table 4.5 shows the data on facilities in Annex IV.

5.3 HR status in the Education Sector: There are 8 posts for Head Teachers and 42 posts for Assistant Teacher sanctioned in 8 GPS and there are 2 Assistant Teacher post vacant. According to the Government policy standard, the teacher student ratio for PPE is 1:30 and for primary class the ratio is 1:45. The data in table 4.2 shows that there are 1531 children enrolled in 8 GPS.

6. Water and Sanitation

6.1 Safe Water Facility: DPHE does not have record on total number of tube wells, Rain water harvesting, PSF and pipe line supply water points in the union. They maintain only GoB supplied water points. This figure widely varies with the community data. Community data shows that the Union has 167 tube wells, 4 RWHS and 4 PSF and out of this 30 points are not functioning. A total of 4829 households (94%) have access to safe water out of 4014.

Sanitation coverage: Sanitation coverage in the Union is good. The union has 4012 (Census 2011) households where 1241 households (30.91%) have hygienic latrines, 1017 HH (25.33%) have unhygienic non water seal, 1450 HH (36.12%) have unhygienic non sanitary latrine and 246 households do not have any latrines. Community data widely varies with this data. Table 5.2 in Annex V shows that 4990 households have hygiene latrines, 1721 households use unhygienic latrines and only 105 households do not have any latrines out of 5137 households.

Status of HR: The Union is served by 0.50 (one for two union) tube well mechanic who is responsible only for the DPHE provided water points. There is a Sub-Assistant Engineer in upazila.

7. Services by NGOs:

There are more than 10 NGOs including BRAC, Care-Bangladesh, JCF, Rupantar, World vision, Caritas working in the Union on health, Nutrition, education, child protection, water and sanitation etc. Rupantar, Care-Bangladesh, BRAC and JCF are implementing C4D, Nutrition and education Project respectively with support from UNICEF.

8. Functional Status of Union Parishad

The Union Parishad is functioning with the Chairman, 12 members and a Secretary. The UP holds coordination meeting in every months regularly. All the standing committees have been formed and most of the committees are functioning and hold meeting to discuss the relevant issues.

Ward Shova: Ward Shovas were held in all the Wards in March and April 2014 and children issues were discussed in many of the Ward Shovas. Members proposed specific needs of children related to education, child rights, safe water and sanitation to incorporate in the UP plan. Last year UP budgeted Taka 1, 33,64,799/- to implement its annual plan for 2013-2014 fiscal year. This budget largely was distributed in road constructions, infrastructures etc. Tk. 140,000/- was allocated for children to address the children issues. In this year the UP allocated Tk.150,000/- for children and total budget for fiscal year 2014-15 is 1,50,10,500/-taka.

Detailed data on the profile are presented in the next pages as annex.

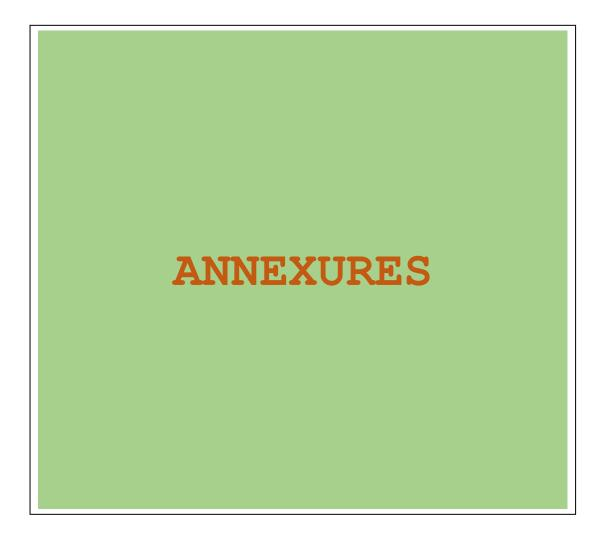


Table 1.1: Sex disaggregated Population data

Ward	Name of village	Popula		Housing (Census	Populat	ion accord	ding to Co	mmunity
		No. of HH	Total	male	female	No. of HH	Total	male	female
01	Khariati	605	2430	1177	1253	410	1685	830	855
02	Khariati	605	2430	1178	1252	610	2893	1413	1480
	Hossenpur,	179	752	374	378	790	3211	1601	1610
03	Jhapbunia	29	115	62	53				
04	Sreedharpur	491	2106	1009	1097	719	3156	1505	1651
	Sonai	68	310	156	154				
05	Khasbagan	265	1034	489	545	409	1845	905	940
	Takipur	13	55	24	31				
06	Satmorok,	69	311	136	175	530	2253	1101	1152
06	Ramnagor	609	2505	1247	1258				
07	Dargapur	362	1384	658	726	532	2158	1058	1100
08	Dargapur	363	1384	659	725	642	2745	1305	1440
09	Dargapur	363	1384	658	726	495	1911	910	1001
	Total	4021	16200	7827	8373	5137	21857	10628	11229

Note: Khariati village is in two wards but Census 2011 considered as one village and all information counted in one place. All information of Khariati village we show in two wards just 50% in each wards. Dargapur village are in three wards (7, 8 and 9) so all information of that village are show equally in three wards.

Table 1.2: Age specific child population Age specific number of children according to the community

Ward	Name of		f Childre								of childi nmunit	
	village	Total Population	0-4	5-9	10-14	15-19	<1	1-2	0-5	5-6	6-10	10-18
01	Khariati	2430	216	294	267	199	41	67	185	85	188	399
02	Khariati	2430	216	294	267	199	72	76	301	89	310	601
22	Hossenpur,	752	57	81	69	62	78	84	280	104	281	587
03	Jhapbunia	115	10	8	7	12						
04	Sreedharpur	2106	177	299	257	187	98	73	241	98	247	489
	Sonai	310	19	30	36	33	67	76	252	59	254	316
05	Khasbagan	1034	112	127	112	83						
	,Takipur	55	2	8	9	3						
06	Satmorok,	311	34	52	34	19	88	70	145	93	143	308
00	,Ramnagor	2505	183	286	293	183						
07	Dargapur	1384	113	144	169	119	87	88	181	94	179	369
08	Dargapur	1384	113	144	169	119	90	90	238	101	236	458
09	Dargapur	1384	113	144	169	119	56	97	217	74	211	412
	Total	16200	1369	1912	1863	1345	679	721	2040	797	2049	3939

Total children: 6489 which is 40.05 % of total population.

ANNEX II

Table 2.1 Number of Children fully immunized or left out

Adm	inistrative unit	Admir	nistrative d	lata	Com	munity da	ta
Ward #	Village	Number of Children <2 yrs	Number of children received all the vaccines	Number of children left out	Number of Children <2 yrs	Number of children received all the vaccines	Number of children left out
01	Khariati				67	67	0
02	Khariati	208	206	2	76	75	1
03	Hossenpur, Jhapbunia				84	82	2
04	Sreedharpur				73	72	1
05	Sonai Khasbagan ,Takipur	212	208	4	76	74	2
06	Satmorok, ,Ramnagor				70	69	1
07	Dargapur				88	85	3
08	Dargapur	204	202	2	90	88	2
09	Dargapur				97	94	3
	Total	624	616	08	721	706	15

Source: Union and upazila health office

Table 2.2: Number of Pregnant women with status of IFA intake

Admii unit	nistrative	Administi Planning	rative data (S Office)	Source: Fa	mily	Communi	ity Data (Sou	ırce: UP Of	ffice/WDC)
ward #	Village	No. of pregnant women	No. of pregnant women completed 4 ANC visits in the last six months	No. of pregnant women have received IFA Tablets	No. of pregnant women have consumed all IFA Tablets	No. of pregnant women	No. of pregnant women completed 4 ANC visits in the last six months	No. of pregnant women have received IFA Tablets	No. of pregnant women have consumed all IFA Tablets
01	Khariati					12	5	9	4
02	Khariati	52	44	45	31	21	6	16	5
	Hossenpur,	32	***	40	01	31		28	
03	Jhapbunia						21	1	16
04	Sreedharpur					25	8	21	6
	Sonai								
05	Khasbagan		45	47	0.0	11	5	10	4
	,Takipur	55	45	47	30				
	Satmorok,								
06	,Ramnagor					11	6	10	5
07	Dargapur					24	12	20	9
08	Dargapur	61	53	56	45	12	5	10	4
09	Dargapur					13	5	11	4
	Total	168	142	148	106	160	73	135	57

Table 2.3: Available Facilities for Health and Family Planning

Ward#	FWC	UHSC / RD	Community Clinics	EPI Out- reach site	Satellite Clinic	EPI site merged with SC	NGO Clinic	Remarks
W#01	-	-	-		-	-	-	
W#02	-	-	-	08	2	2	-	
W#03	-	-	1		-	-	-	
W#04	1	-	-		1	1	-	
W#05	-	-	-	08	-	-	-	
W#06		-	-		3	3	-	
W#07	-	-	-		-	-	-	
W#08	-	-	1	08	1	1	-	
W#09	-	-	1		1	1	-	
Total	01	-	03	24	08	08	-	

Source: union Health staff

Table 2.4: HR Status of Health Services

	MO/AS	S		SACMO)		AHI			HA			CHCP	
Sa	Exi	Vac	San	Exist	Vac	San	Exis	Vac	San	Exis	Vac	Sa	Existing	Vac
n							Ting					n		
01	01	00	01	01	00	01	01	00	03	03	00	03	03	00

Source: Department of Health

Table 2.5: HR Status of Family Planning Services

SACM	0	Sr FWV		FWV		FPI		FWA		MLSS	
Sanc	Exis	Sanc	Exis	Sanc	Exis	Sanc	Exis	San	Exis	San	Exis
01	01	00	00	01	00	01	01	06	04	01	01

Source: Department of Family Planning

ANNEX III

Table 3.1: Situation of Birth Registration, Child Labour, Disability and Children detached from Family

Ward #	Village	Number of children of 1 year who have birth certificate	Number of children engaged in child labour	Children with disability	Number of children are detached from family
01	Khariati	5	16	4	
02	Khariati	4	18	6	
03	Hossenpur, Jhapbunia	7	21	8	
04	Sreedharpur	9	10	9	
05	Sonai Khasbagan ,Takipur	7	22	5	
06	Satmorok, ,Ramnagor	6	25	4	
07	Dargapur	8	32	8	
08	Dargapur	8	21	9	
09	Dargapur	6	18	5	
Total		60	183	58	

Source: UP Office

Table 4.1: Pre-primary Education Coverage

SL#	Name of school	Village	Ward #	Children of 5-6	enr	er of cholled in PE clas	the	Children do not attend school
				years	Boys	Girls	Total	3011001
01	Khoriaty Govt. Primary School	Khoriaty	1	32	17	15	32	
02	Hossenpur Govt. Primary School	Hossenpur	3	45	21	24	45	
03	South khoriaty Govt. Primary School	Khoriaty	3	52	21	31	52	
04	Sredarpur Govt. Primary School	Sredarpur	4	50	22	18	40	10
05	Khasbagan Govt. Primary School	Khasbagan	5	46	25	21	46	
06	Ramnagar Govt. Primary School	Ramnagar	6	23	14	09	23	
07	`Dargapur Govt. Primary School	Dargapur	8	52	32	20	52	
08	`South Dargapur Govt. Primary School	Dargapur	9	52	25	21	46	06
	Total	352	177	159	336	16		

Source: primary Education Office

Note: BRAC renowned national NGO run 7 PPE Centre in this union and covered 197 children those are not included in the upazila GoB status

Table 4.2: Primary Education Coverage

SL#	Name of school	Village	Ward Children of 6 -	Numb enr Prin	Children do not attend school			
			#	10years	Boys	Girls	Total	SCHOOL
01	Khoriaty Govt. Primary School	Khoriaty	1	113	61	52	113	
02	Hossenpur Govt. Primary School	Hossenpur	3	133	69	64	133	
03	South khoriaty Govt. Primary School	Khoriaty	3	265	143	122	265	
04	Sredarpur Govt. Primary School	Sredarpur	4	236	121	115	236	
05	Khasbagan Govt. Primary School	Khasbagan	5	238	128	110	238	
06	Ramnagar Govt. Primary School	Ramnagar	6	116	54	62	116	
07	Dargapur Govt. Primary School	Dargapur	8	229	110	119	229	
08	South Dargapur GPS	Dargapur	9	201	109	92	201	
	Total	1531	795	846	1531			

Source: Primary Education Office.

Note: There are 7 ABL school run by Jagorani Chocro Foundation (JCF) and they covered 200 primary level drop out children but it is not included in upazila primary education official status.

Table 4.3: Secondary Education Coverage

V	Vard	Name of School	Village	Girls	Boys	Total	Out of school children
	8	Dargapur high School	Dargapur	450	349	799	-
	1	Khoriaty high School	Khoriaty	210	233	443	-
		Total		660	582	1242	-
	03	HKS Dakhil Madrasa	Hossenpur	74	97	171	
	07	Dargapur Mohila Madrasa	Dargapur	87	-	87	
		Total		161	97	258	
		Grand Total		821	679	1500	

Source: Upazila education officer/Ward Development Committee

Table 4.4: Number of Educational Institutions

Ward #	Name of village		Numbe	r of Pri	mary ScI	nool		condary hool	Name of Villages
		#s of GPS	#s of Com Sch.	#s of KG Sch ool	Ebted ai-e Madra ssa	NGO Operate d school	#s of Secon dary school	#s of Madrasa (Second ary level)	without School
01	Khariati	1		1		2	1		
02	Khariati	1			1	2			
03	Hossenpur,	1				2		1	
03	Jhapbunia					2			
04	Sreedharpur	1				2			
05	Sonai Khasbagan ,Takipur	1				2			
06	Satmorok, ,Ramnagor	1			1	1			
07	Dargapur	1				2		1	
08	Dargapur	1		1		1	1		
09	Dargapur				1	-			
Tota		8	0	2	3	14	2	2	

Source: Education office and UP

Number of secondary school is very limited and naturally located at far from villages/communities. It may a cause of high drop out at secondary level especially for the girls.

Table 4.5.: HR status in Primary and Secondary education in the union

Total School	Head Teacher		Assistant Teachers					
	Sanctioned	Existing	Sanctioned	Existing	Female	Male	Vacant	
GPS =08	8	8	42	40	22	18	2	
Secondary School=02	2	2	26	23	4	19	3	
Madrasa =04	4	4	41	39	1	38	2	

Source: Upazila education Office

ANNEX V

Table 5.1: Sources of safe water

Admii unit	nistrative	Cer	nsus 2011							
War d no.	Village	НН	HH covered by Number of Tube wells/Tap water	Num ber of Tube wells	#s of PSF and Tap of supply water	#s of RW HS	Numb er of water sourc e are not functi oning	Number of tube wells are arsenic contamin ated	% of HH have acces s to save water	Rem arks
01	Khariati	604	149	28		-	3	21	80%	
02	Khariati	604	149	14		-	2	12	90%	
03	Hossenpur,	179	101	12	1	-	4	9	100%	
	Jhapbunia	29	21						10070	
04	Sreedharpur	491	51	20		-	5	15	78%	
	Sonai	68	0							
05	Khasbagan	262	19	12	1	-	4	9	100%	
	,Takipur	13	3							
06	Satmorok,	69	0	16	1	1	4	11	100%	
00	,Ramnagor	609	0						100 /6	
07	Dargapur	362	157	25		1	3	21	100%	
08	Dargapur	362	157	18		1	6	12	100%	
09	Dargapur	362	157	22	1	1	5	18	100%	
		4014	963	167	4	4	30	128	94%	

Source: UP Office/ DPHE Office/Community

Table 5.2: Sanitation coverage

Adm	ninistrative uni	t	Cer	nsus 201	1		Community Data			
W ard no.	Village	НН	# of HH have hygi ene	# of HH un hyg latrin non water-	nes Non- sanit	# of HH withou t hygien	# of HH	# of HH have hygiene latrines	# of HH have un hygiene latrines	# of HH without latrines
			latrin es	sealed	ary	e latrine s				
01	Khariati	604	156	158	245	45	410	124	211	75
02	Khariati	604	156	158	245	45	610	268	301	41
03	Hossenpur,	179	33	29	109	8	790	297	302	191
00	Jhapbunia	29	15	9	5	0		251	302	131
04	Sreedharpur	491	152	112	184	43	719	246	312	161
	Sonai	68	56	12	0	0				
05	Khasbagan	262	121	124	10	7	409	198	167	44
	,Takipur	13	3	2	3	5				
06	Satmorok,	69	17	20	5	27	530	211	248	71
	Ramnagor	609	178	96	305	30		211	240	7 1
07	Dargapur	362	118	119	113	12	532	243	211	78
08	Dargapur	362	118	119	113	12	642	352	257	33
09	Dargapur	362	118	119	113	12	495	215	217	63
	Total	4014	1241	1077	1450	246	5137	2154	2226	757

Source: Census 2011 Source: UP Office/Community

Human Resources supports for Water and Sanitation Services

Table 5.4: Department of Public Health:

Union	Mechanic		Mason		Remarks
	San.	Exis.	San.	Exis.	
Dargapur	0.5	0.5	-	-	

Source: Public Health (Note: San: Sanction, Exis: Existing)

6.0 Mapping of NGO programs:

War d#	Healt h	Nutrition	WASH	Educa tion	C4D	СР	Agri- culture	Micro- credit	Disaster
01	BRAC	Care- Banglade sh, Shushilon	Shushilon , Caritas, World vision	BRAC, JCF, Caritas , World Vision,	Caritas, Rupant ar	Rupanta r, world vision	Nowabeki Ganomuk hi Foun- dation- NGF, Leaders	brac, G. Bank, NGF, Leaders	World vision, Caritas, Shushilon, Rupantar
02	do	do	do	Do	do	do	do	do	do
03	do	do	do	Do	do	do	do	do	do
04	do	do	do	Do	do	do	do	do	do
05	do	do	do	Do	do	do	do	do	do
06	do	do	do	Do	do	do	do	do	do
07	do	do	do	Do	do	do	do	do	do
80	do	do	do	Do	do	do	do	do	do
09	do	do	do	Do	do	do	do	do	do

(Note: NGO ASA, brac, Grammen Bank, SHEBA, NGO-Fourm, Caritas, World Vision Muslin Aid, Dhaka Ahsania mission, Nyazarin mission, Rupantar are working in this union. There are lack of coordination in between NGOs and NGOs with UP). Five NOGs were working on Emergencies (Disaster Management) and they assist to UDMC to prepared five types of "Union Action plan for Disaster Management due to lack of coordination.

7. Civil society: List of Key Influential peoples and their contact number.

SI#	Name	Village	Profession	Contact Number
1	Paltu Das	Khariati	Elite person	01740-221244
2	Dr.Mostafijur Rahman	Khariati	Doctor	01726-388216
3	M.A Rashid	Khariati	HA	01720-542390
4	Mosharaf Hossain	Sreedharpur	Elite person	01720-505688
5	Horendra Nath	Khasbagan	Teacher	01740-543101
6	Md,Mujibur Rahman	Ramnagor	Elite person	01718-749527

8. Chairpersons of Standing Committees:

SI #	Name of Standing Committee	Name of Chairperson of the Committee	Contact number of Chairperson of the Committee	Remarks
1	Law and Discipline Committee	S.S Jamir Uddin	01770-665520	Up chairman
2	Birth and Death Registration	jahanara Begum	01720-597725	Member of Ward no- 4,5,6
3	Sanitation, water supply and drainage system	Hosnaara Begum	01761-428530	Member of Ward no-1, 2, 3
4	Social welfare and disaster	Dabir Uddin	01714-696380	Member of Ward no-4
5	Resolution of family conflicts and women and children welfare	Marufa Anis	01729-428191	Member of Ward no-7, 8,9
6	Culture and Sports	G.M Nazrul Islam	01739-573504	Member of Ward no-7

11. Union E-learning centre:

Name of Entrepreneur	Mobile Number
Sajeda Khatun	01724-434215
Md.Selim Reja	01735-371921

12. Important Mobile number of Union Parisad:

Name of UP Representative	Designation	Mobile Number
S.S Jamir Uddin	Chairman	01770-665520
Md.Abdul Jalil	Secratary	01718-861102