

Profile of

SREEULA UNION



Upazila: Ashasuni, District: Satkhira

December 2014

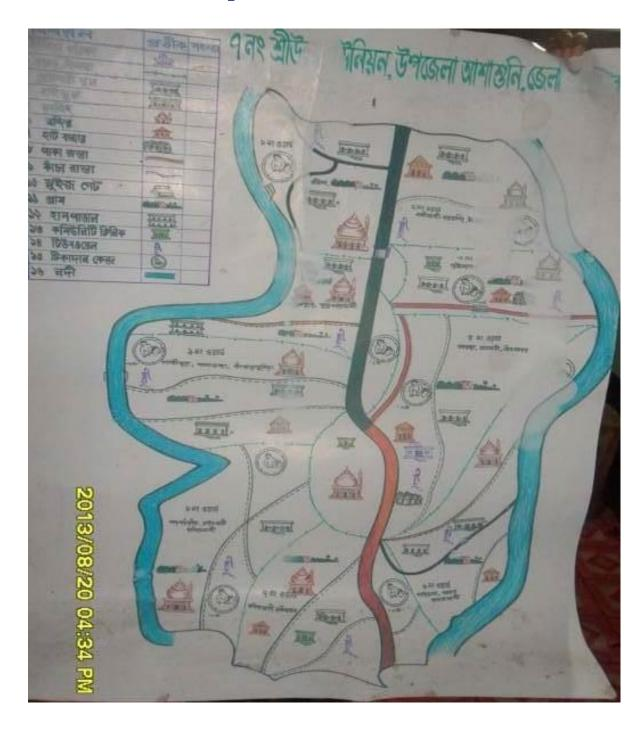
Local Capacity Building and Community Empowerment (LCBCE) Programme.



Table of Content

S1 #	Content	Page #
1.	Union Map	03
2.	Background, Socio-economic conditions , Disaster Vulnerabilities	04
3.	Socio-economic condition	04
4.	Geography	04
5.	Disaster/ Vulnérabilités	04
6.	Hard-to-Reach Areas.	05
7.	Population in general	05
8.	Child Population	06
9.	Snapshot of situation of children and women in the union	06
10.	Health and Nutrition	07
11.	Situation of Birth Registration, Disability and Child Marriage	08
12.	Child Labour	08
13.	Education: Pre Primary, Primary and Secondary level	09
14.	Water and Sanitation	10
15.	Service by NGOs	10
16.	Union Parishad Functional Status	10
17.	Table 1.1: Ward wise Sex disaggregated population data	12
18.	Table 1.2: Age specific child population	13
19.	Table 2.1: Ward wise number of Children fully immunized or left out	14
20.	Table 2.2: Ward wise number of pregnant women with status of IFA intake	15
21.	Table 2.3: Infrastructure and facilities/ Health & FP	16
22.	Table 2.4 and 2.5: HR status of Health and FP	16
23.	Table 3.1: Situation of birth registration child labour, disability	17
24.	Table 4.1: Pre-primary Education coverage	18
25.	Table 4.2: Primary Education coverage	19
26.	Table 4.3: Secondary education coverage	20
27.	Table 4.4: Infrastructure and facilities of Educational institution	21
28.	Table 4.5: HR status of Institution	21
29.	Table 5.1: Source of safe water and water Coverage	22
30.	Table 5.2: Sanitation Coverage	23
31.	Mapping of NGO Programmes	24
32.	Civil Society: List of Key Influential peoples and their contact no.	25
33.	Name and contact number of Chair persons of 5 key standing committees	25
34.	Important Mobile number of Union Parishad	25

Map of Sreeula Union



1. Background, Socio-economic conditions, Disaster Vulnerabilities

1.1 Background

Sreeula is a Union of Ashasuni upazila of Satkhira district. It is situated adjacent to the Kholpetua River. It is ten kilometers away from Assasuni Upazila head quarter. The UP complex is located at Naktara Kali Mondir village. The UP has been established in 1960 by the Pakistan Government. The first Chairman of the union was Abul Hossain Chowdhury who was nominated by the elected ward members. The present UP chairman is Mr. Abu Hena Shakil. Total area of the union is 41.67 sq. km with 25,962 populations in 23 villages. Population density is 1097 per Sq km (Census 2011).

Union Parishad consist (9) nine ward members and (3) three women members who were elected by direct peoples vote and took charge in May 2011. Communication within the union is also good except few villages those are heard to reach. About 75% people of the union are Muslim and rest 25% are from Hindu and other religion.

1.2 Socio-economic condition: Satkhira district is under operation of LGSP (Local

Government Support Programme) supported by World Bank. All unions of Satkhira are under this support. From this project each union parishad allocated approximately Tk. 14-15 Lac per year to implement development work like earthen road, culverts, water sanitation, repair of schools etc. Like other rural areas of this district about 75% percent (approx.) people are living below poverty line. Main occupations of the population are agriculture, fishing, day labor, rickshaw/auto bike puller and small trades. The



main agriculture crop is paddy. There are lots of forests cultivated by the government and private farmers. Fishing is considered as major livelihood, children are engaged in fishing boats resulted deprivation of their rights which is main concern of education.

There is no government and private Bank in this union but it has 2-3 medium size village markets. However, there are NGO, Asa, Najarin Mission, SUS who are involved in micro-credit/financing programme. World Vision, Rupantor are works on good governance. Cow and buffalo milk is available.

1.3 Geography: The union is situated adjacent to the Kholpetua River. It is surrounded by Ashasuni union in the North, Kholpetua River is east, Shavonali union in the west and Shyamnagar upazila in the South.

1.4 Disaster and Vulnerabilities: Cyclone and tidal wave is major disaster of the area. Last two devastating disaster SIDR and AILA has affected the union and due to that people has lost their livelihood, houses and assets. People are always in fear of cyclone especially during monsoon reason. There are 6 cyclone shelter at the union which is being under Construction and rest are



in schools. The under construction Cyclone shelter is in Mariyala village. The Chairman of the Union working is hard to make the shelter Safe, child friendly, and also women friendly during the Disaster. The Union Disaster Management Committee (UDMC) has assessed the

disaster vulnerabilities considering local context and developed disaster preparedness and response plan in the last year with the support of LCBCE - UNICEF.

1.5. Hard-to-Reach Areas: There are hard to reach areas in the union as internal communication yet to develop. Paved constructed road is not prominent but with some kaccha (mud) road connected with almost all the villages of the union. Motor cycle and Van are usually used within the union for communication. People do not face much difficulty to have access to social service facilities. Distance and communication mood are given below;

SI#	Name of Village	Distance from Union Parishad	Mood of Communication
1	Bilboxer	2.5 KM	Engine van, Motor Cycle
2	Dhalir chack	2.5 KM	Motor Cycle, Engine van
3	Nasimabad	3 KM	Engine van, Motor Cycle
4	KalimaKhali	3 KM	Engine van, Motor Cycle
5	Baliakhalia	2 KM	Engine van, Motor Cycle
6	Gaipur	2.5 KM	Engine van, Motor Cycle
7	Radharaty	2.5 KM	Engine van, Motor Cycle

2. Population Profile:

2.1 Population in general

According to population Census 2011 The Union has a total population 25962 in 5846 house hold and population density is 1097 per Sq Km. But there is a variation on the size of population of the Union as "the holding assessment 2013-2014" which was conducted by union parishad, itself, and enumerated the total population is 29238 and the number of households 6140. The Union Parishad claimed that the holding assessment is updated and correct. Around (19476 person) 75.01% population of this union are Muslim, (6365 person) 24.51% are Hindus and (121 person) 0.48% from Christian religion.

The details are shown in the Table 1.1 in the Annex I.

2.2 Child Population: According to the Census 2011, total child population in the union from 0 to 19 years are 10478 which is 40.36% of total population (0-4 is 2227, 5-9 is 3031, 10-14 is 2927 and 15-19 is 2293. Community data provides more age specific information than census data and the total child population from 0 to 18 years are 12272, which is 41.97% of total population, 0-1 year is 559, 1 to 2 years 440, 0 to 5 years 3303, 5 to 6 years 1777, 6 to 10 years 4398 and 10-18 years 4571. This gives an increased population number than Census as usual.

Table 1.2 shows the details.

Part B: Situation of Children and Women

The following chapters describe the sector wise facilities and situation of children and women in the Union. The following table gives a snapshot of the situation of children and women in the union:

Table 1: Snapshot of Situation of children and women in the union

Indicators	Total	Received	Not Received
Number of pregnant women who have received / not received IFA tablets	264*	251*	13*
No of pregnant mothers who have completed 4 ANC visits	264*	249*	15*
No of delivery take place in health centers (institutional delivery)			No data
No of 1 year old children having / not having birth	605*	73**	532**
No of birth registration within 45 days of birth		00**	
No of 1 year old children who have completed all the vaccines and left out	605*	590*	15*
No. of children <5 with / without recommended weight and height			No data
No. of children in PPE/ out of PPE	543*	524*	19*
No. of children in / out of school (Primary)	3107*	3085*	22* But drop out child covered by ABL school are 176
No. of children in / out of school (Secondary)		2363*	No data of total children
No of children engaged in labor		162**	
Children with disabilities		100**	
No. of children not living with families			No data
No of children below 18 who are married			No data
No of households with / without access to safe water	6140**	1594**	4546*
sources			
No of households with / without sanitary latrines	6140**	3031**	3109**
No of female headed households			No data

*administrative data, **community data ***BRIS data as of December 2014

The union has 264 pregnant women as of December 2014 and out of them 251 have visited the health center for checkup and take the IFA tablet in different number. However 249 Pregnant Women have completed 4 ANC visits and 15 not receive the full package of service. None of the health centers in the union have any facility for deliver so no administrative data is available on this indicator. The table above shows that 590 under 2 years' age children received full coverage of vaccination out of 6057. Community data also shows that 58 children not received full package of vaccine out of 538. Data are not available on nutritional status of children in any form. Community do not have much idea on this however, they identify healthy (fatty) and unhealthy (thin) children and think that most of the children are healthy. Health centers do not record the height or weight of the children. 532 children of 1 year do not have birth certificate out of 605 children (Community data). Birth registration within 45 days not yet occurred but overall birth registration status of Sreeula union is good. As upazila primary education office there are 543 children and out of

them 524 are enrolled in PPE at GPS and only 19 children are out of PPE class. DPEO Survey also mentioned there are primary aged children 3107 and enrolled in primary school are 3085. On the other hand NGO JCF run 11 ABL school and covered 176 primary level drop out children those also not included in GoB status. There are 1840 children enrolled in secondary level school and 523 enrolled in secondary level Madrasa but no data in GoB or community about drop out number from secondary level. As community assumption significant number of children are out of secondary education in the union. Child marriage is occurred but it is not recorded as the age is recorded above 18 years in the register during marriage.

3. Health and Nutrition

3.1 Situation of Children and Women in the Union

According to the community 480 children have received full package of vaccines out of 538. This figure varies with the data provided by health sector which is 605 and received full doze of vaccine are 590 that means only 15 are out of vaccine received. Community think that every child is vaccinated may not be full doze however, there might be a few left out children which are not counted or recorded.



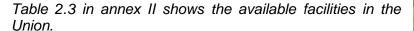
Table 2.1 shows the Number of children fully immunized or left out in Annex II.

Community data says that the Union has 199 pregnant women as of October 2014 but only 134 have completed 4 ANC visits and 116 have consumed @ 100 IFA tablets during last six months (Source: WDC as of September 2014). This data varies with the administrative data i.e. Family Planning Office enlisted 264 pregnant women out of which 249 have completed 4 ANC visits and 219 have consumed @ 100 IFA as of December 2014.

Table 2.2 shows the Number of Pregnant women with status of IFA intake in Annex II.

Few institutional delivery takes place in the upazila level. Institutional delivery is very low and it is assumed by the community that 25 to 30 delivery take place in upazila/ district health center. These deliveries mostly occur in case of complicacy or in the case of women from well off families or who are very aware.

3.2 Facilities and services available in the Union: The Union has a Family Welfare Center (FWC), 3 functional Community Clinics (CC), 8 Satellite Clinics and 24 EPI sites. There are health services in the Union provided by NGOs which are mainly community awareness.





3.3 Status of Human Resource:

3.3.1 Department of Health: The Union is served by 1 SACMO, 1 Assistant Health Inspector (AHI), 5 out of 6 Health Assistants and 3 CHCP. There is one Health Assistant position vacant in this union. Shortage of health staffs hampers the regular health service in the community so community people are not getting adequate health service.

Table 2.4 in annex II shows the HR status of Health services in the Union.

3.3.2 Department of Family Planning: The Union is served by 1 Family Welfare Visitor (FWV), 1 Family Planning Inspector (FPI), 5 out of 6 Family Welfare Assistants (FWA) and there are one SACMO and one FWA vacant positions. As community people information they are not getting satisfactory service from the Family planning department.

Table 2.5 in annex II shows the HR status of Family Welfare services in the Union.

4. Situation of Birth Registration, Disability, Child Marriage and Child Labour

- **4.1 Birth Registration:** A significant number of children of one year old do not have birth certificate even they are not registered in BRIS. Community data shows that only 73 children have birth certificates out of 605 children. Till December 2014, there are no birth registration occurred within 45 days of birth. (BRIS data). The Union Parishad is well equipped for providing services for ensuring birth registration of children. It is served by a Secretary, and two UISC Entrepreneurs. This progress happened with the support of the District, Upazila administration, UNICEF and NGOs joint efforts. The UP is providing free services to the children of below two years.
- **4.2 Children with Disability:** There are 100 children with disability in the union. Few of them are attending school and many of them do not have opportunity to attend school as the school does not have physical structure or friendly environment that encourages them to stay. Data are not available neither with the community or the government department on how many children are attending schools and how many do not attend.
- **4.3 Child Marriage**: Though child marriage occurs, no data available on child marriage.
- **4.4 Children detached from families:** Some children are detached from their family. However, the community do not have information on whether these children are all orphan or where they are engaged. The UP is trying to collect the real information and accordingly make a plan for their survival.
- **4.5 Status of HR:** The Union has <u>one Secretary</u> who is responsible for all the activities in the UP including birth registration. According to the UP Act 2009, the UP should have at least another staff who will look after the accounts and other administrative issues. However, the UISC Entrepreneurs are providing support in birth registration. The Union is also served by a government social worker.
- **4.6 Child Labour:** According to the community the Union has 162 children who are engaged with informal labour force. Children are mainly engaged in agricultural works, fishing and non-formal sector like in the tea stall, Motor Cycle repairing garage and small hotels and restaurants. And these children are out of schools. Though some of the children are getting

conditional cash transfer from the government supported by UNICEF, it is not able to cover all of the children out of school.

5. Education: Pre Primary, Primary and Secondary Education

5.1 Coverage of Education: According the survey conducted by the DPE, the Union has a

total of 543 pre-school aged children and 524 are enrolled in pre-primary class run by government. The total number of children of aged 5 to 6 differs with the data provided by community which is 1777.



Some NGOs are running PPE School but they do not conduct any survey on how many eligible children are in the Union rather they use the departmental data and enrol children within the surrounding area of the government primary school. According to the community people, there are many children who do not attend in pre-primary class because lack of knowledge on early learning age, shortage of centres or school within their reach (within a kilo meter) and for poor road communications.

At primary level there are 3107 children of 6-10 years old and 3085 are enrolled in the primary schools run by Government that means only 22 children are not enrolled. But one NGO named JCF run 11 ABL school and covered 176 primary level drop out children those are not included in GoB status. According to community information till some children are not enrolled in the primary schools. Many children are attending Madrassa for their education both at primary and secondary level and data are not available. Community data of this age group differs with the administrative data.

At secondary level, there are 2363 children are enrolled in different schools (Girls: 1156 & boys: 1207) students are enrolled in three secondary level registered schools and three secondary level Madrasa within the union. According to the Table 4.3 there are no data for out of school children. If we consider the child population data (Census 2011), the secondary school going children are 3157 or more and the school enrolment is 2496 which means that a large number of children (661) are not enrolled or do not attend in or dropped out from secondary education (Age 11-16 only).

Table 4.1, 4.2, and 4.3: shows the data on Children enrolment in education in Annex IV.

5.2 Available Facilities: The Union has 16 Government Primary Schools (GPS), 2 Ebtedaie Madrasa and 11 ABL school run by JCF to cover PPE, primary education and drop out children. There are 3 secondary school and 3 secondary level madrasa to cover the secondary level education. There are 5 small village till have no Government Primary School of NGO school.

Table 4.5 shows the data on facilities in Annex IV.

5.3 HR status in the Education Sector: There are 16 posts for Head Teachers and 73 posts for Assistant Teacher sanctioned in 16 GPS and there are no any vacant post. According to the Government policy standard, the teacher student ratio for PPE is 1:30 and for primary class the ratio is 1:45. The data in table 4.2 shows that there are 3107 children enrolled in 16 GPS and four school do not follow this standard and the average class size of these schools is more than 50 PPE children /teacher. Discussion with different school teachers and community, it is found that a few of the schools are overcrowded and more than 55 children are enrolled in each class. This overcrowds hampers the learning process of the children.

6. Water and Sanitation

6.1 Safe Water Facility: DPHE does not have proper record on number how many number of tube wells, Rain water harvesting, PSF and pipe line supply water points in the union. They have record only GoB provided water source. According to the Census 2011, 66.78% (3904 HH) households have tube wells water facilities. This figure widely varies with the community data. Community data shows that the Union has 251 tube wells, 1 RWHS and 8 PSF and out of this 34 points are not functioning. Total 234 tube well are arsenic contaminated so very few HH have access to save water source though about 26% HH have

access to tube-well water. According to the Government Policy, every 5 households should have one safe water points.

Sanitation coverage: Sanitation coverage in the Union is fair. The union has 5846 (Census 2011) households where 653 households (11.17%) have hygienic latrines, 2729 HH (46.68%) have unhygienic non water seal, 2288 HH (39.14%) have unhygienic non sanitary latrine and 176 households do not have any latrines. Community data widely varies with this data. Table 5.2 in Annex V shows that 3031 households (49.36%) have hygiene latrines, 3076 households (50.10%) use unhygienic latrines and only 33 households do not have any latrines out of 6140 households

Status of HR: The Union is served by 0.50 (one for two union) tube well mechanic who is responsible only for the DPHE provided water points. There is a Sub-Assistant Engineer in upazila.

Services by NGOs:


There are more than 11 NGOs including BRAC, Care-Bangladesh, JCF, Rupantar, World vision, Caritas, Shushilon working in the Union on health, Nutrition, education, child protection, water and sanitation etc. Rupantar, Care-Bangladesh, BRAC and JCF are implementing C4D, Nutrition and education Project respectively with support from UNICEF C4D, Nutrition and education Section.

8. Functional Status of Union Parishad

The Union Parishad is functioning with the Chairman, 12 members and a Secretary. The UP holds coordination meeting in every months regularly. All the standing committees have been formed and most of the committees are functioning and hold meeting to discuss the relevant issues.

Ward Shova:

Ward Shovas were held in all the Wards in March and April 2014 and children issues were discussed in many of the Ward Shovas. Members proposed specific needs of children related to education, child rights, safe water and sanitation to incorporate in the UP plan. Last year UP budgeted Taka 1, 33, 64,799/= to implement its annual plan for 2013-2014 fiscal year. This budget largely was distributed in road constructions, infrastructures etc. Only Tk.1, 40,000/= was allocated for children to address the children issues. In this year the UP allocated Tk.1, 50,000/= for children and total budget for fiscal year 2014-15 is 1, 50, 10,500/= taka.



Detailed data on the profile are presented in the next pages as annex.

Table 1.1: Sex disaggregated Population data

War d#	Name of village	Populati 2011	on and	Housing	Census	Populati	on accord	ding to Co	mmunity
	J	No. of HH	Total popula	male	female	No. of HH	Total	male	female
01	Sreeula	850	3793	1938	1855	935	2931	1389	1542
	North Puizala	242	1144	578	566				
02	Boysin	82	363	185	178	407	2520	1227	1293
	Laxmikhali	86	338	176	162				
03	South Puizala	475	2288	1158	1130	469	2743	1256	1487
0.4	Mohishkur	370	1637	827	810	212		4	4===
04	Bura Kharati	266	1169	589	580	610	3330	1572	1758
	Naktara	360	1639	801	838				
	Thanaghata	120	445	232	213				
05	Bil Bakchar	135	592	297	295	1031	3509	1693	1816
	Dalir Char	118	529	281	248				
	Bil Thanaghata	27	146	78	68				
	Mariala	393	1817	930	887				
06	Bakchar	270	1319	678	641	853	4632	2201	2431
	Hazrakhali	88	427	230	197				
07	Kalimakhali	416	1736	797	939	590	3880	1875	2005
U/	Nasimabad	229	962	441	521	590	3000	1075	2005
	Nangal Daria	257	1066	524	542				
08	Radharati	166	676	335	341	560	2742	1308	1434
	Balia khali	170	748	390	358				
	Gazipur	319	1404	713	691				
09	Baladanga	136	548	247	301	685	2951	1405	1546
	Kakrabunia	271	1176	604	572				
Total		5846	25962	13029	12933	6140	29238	13926	15312

Note: Puizala village is in ward # 2 and 3 named North Puizala and South Puizala, Maximum portion in ward # 3 as South Puizala, so considered 2/3 area for this ward.

Table 1.2: Age specific child population Age specific number of children according to the community

War d#	Name of	# of accordi	Child	ren a ensus 2		ucture	# of			tructure y (UP O		ling to
	village	Total Popu- lation	0-4	5-9	10-14	15-19	<1	1-2	0-5	5-6	6-10	10-18
01	Sreeula	3793	319	482	425	368	41	26	374	266	364	426
	North Puizala	1144	101	117	120	95						
02	Boysin	363	24	39	34	29	40	44	385	233	299	411
	Laxmikhali	338	20	24	29	28						
03	South Puizala	2288	201	233	240	190	51	38	354	149	470	445
0.4	Mohishkur	1637	139	190	162	151	<i>5</i> 4	7.1	256	222	<i>C</i> 5.4	651
04	Bura Kharati	1169	90	133	122	110	54	51	356	233	654	651
	Naktara	1639	134	170	180	138						
	Thanaghata	445	30	49	36	32						
05	Bil Bakchar	592	62	66	49	46	50	32	367	367 131	418	452
	Dalir Char	529	31	42	60	58						
	Bil Thanaghata	146	12	15	16	13						
	Mariala	1817	176	211	198	153						
06	Bakchar	1319	100	164	145	119	50	51	369	106	498	499
	Hazrakhali	427	34	43	41	20						
07	Kalimakhali	1736	170	200	238	146	47	33	312	362	678	618
	Nasimabad	962	88	157	126	103	47	33	312	302	0/0	010
08	Nangal Daria	1066	79	142	117	87						
	Radharati	676	53	97	103	67	56	100	397	125	440	485
	Balia khali	748	76	101	99	65						
09	Gazipur	1404	132	152	161	129						
	Baladanga	548	63	68	75	35	170	65	389	172	577	584
	Kakrabunia	1176	93	136	151	111						
	Total	25962	2227	3031	2927	2293	559	440	3303	1777	4398	4571

Total children: 10478 which is 40.36% of total population. Total Children is 12272 which is 41.97% of total population (Com. Data).

Table 2.1 Number of Children Fully immunized or left out

Admi	nistrative unit	Admir	nistrative d	ata	Com	munity da	ta
Ward #	Village	Number of Children<2 yrs	Number of children received all the vaccines	Number of children left out	Number of Children<2 yrs	Number of children received all the vaccines	Number of children left out
01	Sreeula				81	71	10
	North Puizala						
02	Boysin	195	190	5	56	49	7
	Laxmikhali						
03	South Puizala				42	35	7
0.4	Mohishkur				14	0	C
04	Bura Kharati				14	8	6
	Naktara						
	Thanaghata						
05	Bil Bakchar	216	210	6	25	20	5
	Dalir Char	210	210	0			
	Bil Thanaghata						
	Mariala						
06	Bakchar				61	53	8
	Hazrakhali						
07	Kalimakhali				42	35	7
	Nasimabad				,_		,
08	Nangal Daria						
	Radharati	194	190	4	32	30	2
0.0	Balia khali						
09	Gazipur						
	Baladanga				185	179	6
	Kakrabunia	005	500	45			F.0
	Total	605	590	15	538	480	58

Source: Union and upazila health office

Table 2.2: Number of Pregnant women with status of IFA intake

Admin	istrative unit	Adminis Planning		(Source:	Family	Commur	nity Data (S	ource: WI	DC)																	
ward #	Village	No. of pregnant women	No. of pregnant women completed 4 ANC visits in the last six months	No. of pregnant women have received IFA Tablets	No. of pregnant women have consumed all IFA Tablets	No. of pregnant women	No. of pregnant women completed 4 ANC visits in the last six months	No. of pregnant women have received IFA Tablets	No. of pregnant women have consumed all IFA Tablets																	
01	Sreeula					8	5	7	4																	
02	North Puizala Boysin	86	81	81	72	7	6	7	5																	
	Laxmikhali																									
03	South Puizala					17	15	17	14																	
04	Mohishkur					29	22	24	18																	
04	Bura Kharati					29	22	24	10																	
	Naktara																									
	Thanaghata																									
05	Bil Bakchar											0.0	00	00	00			0.0	00				00		14	8
	Dalir Char	88	85	86	74																					
	Bil Thanaghata																									
	Mariala																									
06	Bakchar					31	23	25	21																	
07	Hazrakhali																									
07	Kalimakhali					32	25	30	22																	
08	Nasimabad																									
00	Nangal Daria							_																		
	Radharati	90 83		84	73	8	4	5	3																	
09	Balia khali	30 03																								
09	Gazipur					50	00	0.5	23																	
	Baladanga					53	26	35																		
	Kakrabunia Total	004	040	054	040	400	404	450	440																	
	Total	264	249	251	219	199	134	159	116																	

Table 2.3: Available Facilities for Health and Family Planning

Ward #	FWC	UHSC/ RD	Community Clinics	EPI Out- reach site	Satellite Clinic	EPI site merged with SC	NGO Clinic	Remarks
W#01	1	-			-	-	-	
W#02	-	-		08	1	1	-	
W#03	-	-	1		1	1	-	
W#04	-	-	-		1	1	-	
W#05	-	-	1	08	2	2	-	
W#06		-	-		1	1	-	
W#07	-	-	-		-	-	-	
W#08	-	-	1	08	1	1	-	
W#09		-	-		1	1	-	
Total	1	-	3	24	08	08	-	

Source: union Health staff

Table 2.4: HR Status of Health Services

MO			SACMO		AHI			HA		CHCP				
San	Exi	Vac	San	Exist	Vac	San	Exis Ting	Vac	San	Exis	Vac	San	Exis ting.	Vac
-	-	-	1	1	-	1	1	-	6	5	1	3	3	-

Source: Department of Health

Table 2.5: HR Status of Family Planning Services

				FPI		FWV	V	Sr FW	Ю	SACM
is San Ex	Exis	San	Exis	Sanc	Exis	Sanc	Exis	Sanc	Exis	Sanc
	5	6	1	1	1	1	_	_	_	1
	J			!						
Ex1		San 6	1 1	Sanc 1	Exis 1	Sanc 1	EX1S	Sanc	Exis	Sanc 1

Source: Department of Family Planning

Table 3.1: Situation of Birth Registration, Child Labour, Disability and Children detached from Family

Ward #	Village	Number of children of 1 year who have birth certificate	Number of children engaged in child labour	Children with disability	Number of children are detached from family
01	Sreeula	0	44	9	-
	North Puizala				
02	Boysin	2	0	2	-
	Laxmikhali				
03	South Puizala	4	0	12	-
0.4	Mohishkur	1	11	1.5	
04	Bura Kharati	1	11	15	-
	Naktara				
	Thanaghata				
05	Bil Bakchar	13	6	14	-
	Dalir Char				
	Bil Thanaghata				
	Mariala				
06	Bakchar	13	22	4	-
	Hazrakhali				
07	Kalimakhali	0	23	21	_
	Nasimabad	Ü	23	21	
08	Nangal Daria				
	Radharati	4	15	14	-
	Balia khali				
09	Gazipur				
	Baladanga	36	41	9	-
	Kakrabunia				
	Total	73	162	100	-

Source: UP Office

Table 4.1: Pre-primary Education Coverage

SI #	Ward #	Village	Name of school	Children of 5-6 years	f 5-6 enrolled in the PPE class			
					Girls	Boys	Total	school
1	1	Sreeula	Sreeula GPS	73	39	34	73	0
2	2	North Puizala	Puizala GPS	33	12	21	33	0
3	2	Boarsing	Boarsing GPS	13	6	7	13	0
4	2	Laxmipur	Laxmipur GPS	20	12	5	17	3
5	3	South Puizala	South Puizala GPS	26	10	16	26	0
6	4	Mohiskur	Mohiskur GPS	41	30	11	41	0
7	4	Burakharaty	Burakharaty GPS	16	8	8	16	0
8	5	Billboxer	Billboxer GPS	15	5	10	15	0
9	5	Naktara	Naktara GPS	33	16	17	33	0
10	5	Thanaghata	Thanaghata Bakcher GPS	24	12	7	19	5
11	6	Mariala	Mariala GPS	54	28	26	54	0
12	6	Boxer	Boxer GPS	37	14	22	36	1
13	7	Kalimakhali	Kalimakhali GPS	60	22	28	50	10
14	8	Baliakhali	Baliakhali GPS	32	17	15	32	0
15	9	Gaziour	Gaziour GPS	45	20	25	45	0
16	9	Kakrabuniya	Kakrabuniya GPS	21	9	12	21	0
			Total	543	260	264	524	19

Source: primary Education Office

Table 4.2: Primary Education Coverage

S1 #	Ward #	Village	Name of School	Children of 6-10 yrs	Number of children enrolled in the primary school			Number Children do not attend
					Girls	Boys	Total	school
1	1	Sreeula	Sreeula GPS	184	91	93	184	
2	2	North Puizala	Puizala GPS	176	85	91	176	
3	2	Boarsing	Boarsing GPS	90	38	52	90	
4	2	Laxmipur	Laxmipur GPS	60	29	31	60	
5	3	South Puizala	South Puizala GPS	132	61	71	132	
6	4	Mohiskur	Mohiskur GPS	217	115	102	217	
7	4	Burakharaty	Burakharaty GPS	107	52	55	107	
8	5	Billboxer	Billboxer GPS	569	275	286	561	8
9	5	Naktara	Naktara GPS	278	133	140	273	5
10	5	Thanaghata	Thanaghata Bakcher GPS	92	50	42	92	
11	6	Mariala	Mariala GPS	235	110	125	235	
12	6	Boxer	Boxer GPS	168	76	87	163	5
13	7	Kalimakhali	Kalimakhali GPS	239	110	125	235	4
14	8	Baliakhali	Baliakhali GPS	188	85	103	188	
15	9	Gaziour	Gaziour GPS	273	133	140	273	
16	9	Kakrabuniya	Kakrabuniya GPS	99	54	45	99	
	Total				1497	1588	3085	22

Source: Primary Education Office.

Note: Table shows that out of children 22. There are 11 ABL school run by "Jagorani Chocro Foundation" (JCF) and they covered 176 primary level drop out children but it was not included in upazila primary education official status.

Table 4.3: Secondary Education Coverage

Ward	Name of School	Village	Girls	Boys	Total	Out of school children
01	Sreeula High School	Sreeula	312	320	632	-
02	Puizala High School	North Puizala	194	184	378	-
06	Mariala High School	Mariala	399	431	830	-
	Total for Hi	gh School	905	935	1840	
01	Sreeula Dakhil Madrasa	Sreeula	59	78	137	-
07	Kalimakhali Fazil Madrasa	Kalimakhali	89	98	187	-
09	Gazipur Aliya Madrasa	Gazipur	103	96	199	
	Total for	251	272	523		
	Total for secondary	/ level	1156	1207	2363	-

Source: Upazila education officer/Ward Development Committee (School 3, Madrasa 3)

Table 4.4: Number of Educational Institutions

War d#	Name of village		Numl	per of Prin	nary Schoo	ol		econdary hool	Name of Villages
uπ		#s of	#s of	#s of	Ebtedai-	NGO	#s of	#s of	without
		GPS	Com.	KG	e	Operate	Seconda	Madrasa	School
			Sch.	School	Madrass	d school	ry school	(Secondar y level)	
01	Sreeula	1	-	-	а 1	3	1	1 1	_
	North Puizala	1	-	-	-	-	1	_	-
02	Boysin	1	_	_	_	_	_	_	_
	Laxmikhali	1	_	-	_	_	-	-	-
03	South Puizala	1	-	-	-	1			
0.4	Mohishkur	1	-	-	-	1	-	-	-
04	Bura Kharati	1	-	-	-	-	-	-	-
	Naktara	1	-	-	-	1	-	-	-
	Thanaghata	1	-	-	-	-	-	-	-
05	Bil Bakchar	1	-	-	-	-	-	-	-
	Dalir Char		-	-	-	-	-		√ (HH-118)
	Bil Thanaghata		-	-	-	-	-	-	√ (HH-27)
	Mariala	1	-	-	1	-	1	-	-
06	Bakchar	1							
	Hazrakhali		-	-	-	-			√ (HH-88)
07	Kalimakhali	1	-	-	-	1		1	
	Nasimabad		-	-	-	-			√ (HH-229)
08	Nangal Daria		-	-	-	1	-	-	-
	Radharati					-			√ (HH-166)
	Balia khali	1				1			
09	Gazipur	1	-	-	-	-	-	1	-
	Baladanga		-	-	-	1	-	-	-
	Kakrabunia	1				1			
	Total	16			02	11	03	03	

Source: Education office and UP

Number of secondary school is very limited and naturally located at far from villages/communities. It may a cause of high drop out at secondary level especially for the girls.

Table 4.5.: HR status in Primary and Secondary education in the union

Total School	Head Teacher		Assistant Teachers					
	Sanctioned	Existing	Sanctioned	Existing	Female	Male	Vacant	
GPS = 16	16	16	73	73	40	33	-	
Secondary School=3	03	03	39	35	10	25	04	
Madrasa =3	03	03	33	27	4	23	06	

ANNEX V

Table 5.1: Sources of safe water

Admir	nistrative unit	Census 2011							
Ward no.	Village	#s of HH covered by Tube well/ Tap water	Number of Tube wells	#s of PSF and Tap of supply water	#s of RWHS	Number of water source are not functioning	Number of tube wells are arsenic contaminat ed	% of HH have access to save water	Remarks
01	Sreeula	381	8	2	0	2	7	382	
	North Puizala	102							
02	Boysin	60	11	3	0	4	10	12	
	Laxmikhali	69							
03	South Puizala	201	14	2	0	8	13	105	
04	Mohishkur	370	47	1	1	2	45	222	
04	Bura Kharati	266	77	1	1	2	73		
	Naktara	316							
	Thanaghata	0							
05	Bil Bakchar	82	31	0	0	4	30	279	
	Dalir Char	118							
	Bil Thanaghata	12							
	Mariala	117							
06	Bakchar	168	37	0	0	0	33	43	
	Hazrakhali	51							
07	Kalimakhali	292	33	0	0	4	31	181	
	Nasimabad	224							
08	Nangal Daria	255							
	Radharati	106	45	0	0	6	43	312	
0.0	Balia khali	120							
09	Gazipur	319	2.5						
	Baladanga	4	25	0	0	4	22	58	
	Kakrabunia	271						456.1	
	Total	3904 = 66.78%	251	8	1	34	234	1594= 25.96%	

Source: UP Office/ DPHE Office/Community

Table 5.2: Sanitation coverage

Administrative unit				Census 201	11		Community Data				
Ward no	Village	НН	# of HH have hygiene latrines	# of HH r hygiene non water- sealed		# of HH without any latrines	# of HH	# of HH have hygiene latrines	# of HH have un hygiene latrines	# of HH without latrines	
01	Sreeula	850	84	175	578	13	935	251	682	2	
	North Puizala	242	42	125	53	23			347	5	
02	Boysin	82	0	4	78	0	407	55			
	Laxmikhali	86	0	64	22	0					
03	South Puizala	475	82	245	105	44	469	233	226	10	
	Mohishkur	370	124	206	32	8				2	
04	Bura Kharati	266	1	135	130	0	610	214	394		
	Naktara	360	9	202	145	4					
	Thanaghata	120	2	118	0	0	1031				
05	Bil Bakchar	135	0	13	107	15		417	602	12	
	Dalir Char	118	0	97	0	21					
	Bil Thanaghata	27	0	27	0	0					
	Mariala	393	3	266	121	3					
06	Bakchar	270	21	205	44	0	853	588	265	0	
	Hazrakhali	88	0	76	12	0					
07	Kalimakhali	416	39	183	179	14	590	249	341	0	
	Nasimabad	229	14	91	119	5	330	243	341	U	
08	Nangal Daria	257	23	84	138	12					
	Radharati	166	1	88	76	1	560	504	56	0	
	Balia khali	170	35	63	69	2					
09	Gazipur	319	163	128	28	0					
	Baladanga	136	0	1	130	5	685	685 520	520	163	2
	Kakrabunia	271	10	133	122	6					
	Total	5846	653	2729	2288	176	6140	3031	3076	33	

Source: Census 2011 Source: UP Office/Community

Human Resources supports for Water and Sanitation Services

Table 5.4: Department of Public Health:

Union	Mechanic		Mason		Remarks
	San.	Exis.	San.	Exis.	
Sreula	0.5	0.5	-	-	

Source: Public Health (Note: San: Sanction, Exis: Existing)

6.0 Mapping of NGO programs:

Ward #	Health	Nutrition	WASH	Education	C4D	СР	Agri- culture	Micro- credit	Disaster
01	BRAC	Care- Bangladesh, Shushilon	Shushilon, Caritas, World vision	JCF, Caritas, World Vision,	Caritas, Rupantar	Rupantar, world vision	World vision, Caritas	brac, ASA	World vision, Caritas, Shushilon, Rupantar
02	do	do	do	do	do	do	do	do	do
03	do	do	do	do	do	do	do	do	do
04	do	do	do	do	do	do	do	do	do
05	do	do	do	do	do	do	do	do	do
06	do	do	do	do	do	do	do	do	do
07	do	do	do	do	do	do	do	do	do
08	do	do	do	do	do	do	do	do	do
09	do	do	do	do	do	do	do	do	do

(Note: NGO ASA, brac, , Caritas, World Vision, Rupantar are working in this union. There are lack of coordination in between NGOs and NGOs with UP). Three NOGs were working on Emergencies (Disaster Management) and they assist to UDMC to prepared five types of "Union Action plan for Disaster Management due to lack of coordination.

7. Civil society: List of Key Influential peoples and their contact number.

SI#	Name	Village	Profession	Contact Number
1	Mosaraf Hossain	Sriula	Elite person	01827190024
2	Md Abdullah	Naktara	Teacher	01718896912
3	Rafija Khanam	Naktara	НА	01715915920
4	Himansu Kumar	Gazipur	Elite person	01721760769

8. Chairpersons of Standing Committees:

SI#	Name of Standing Committee	Name of Chairperson of the Committee	Contact number of Chairperson of the	Remarks
			Committee	
1	Law and Discipline Committee	Dipali Rani	01714353599	Member of Ward no-1,2,3
2	Birth and Death Registration	Shohidul Islam	01732143200	Member of Ward no-1
3	Sanitation, water supply and drainage system	Shofiqul Islam	01718019900	Member of Ward no-3
4	Social welfare and disaster	Akter Hossain	01711965463	Member of Ward no-4
5	Resolution of family conflicts and women and children welfare	Rumaia Pervin	01736696677	Member of Ward no-4,5,6

11. Union E Learning centre:

Name of Entrepreneur	Mobile Number
Hemonsho Kumar Mondol	01721760769

12. Important Mobile number of Union Parisad:

Name of UP Representative	Designation	Mobile Number
Abu Hena Shakil	Chairman	01711579825
Abdus Sobur	Secretary	01731325266